



The SUMP of Malmö

2016-10-20 Rimini

Andreas Nordin
Project manager Malmö SUMP







From industrial city to city of knowledge

- Sustainable urban development as a motto
- Investments: university college, new city library and the housing fair Bo01, transformation of Western harbour
- 2000 Öresund Link inaugurated
- 2010 The City Tunnel is opened
- 2014 The Malmö Express (BRTsystem)





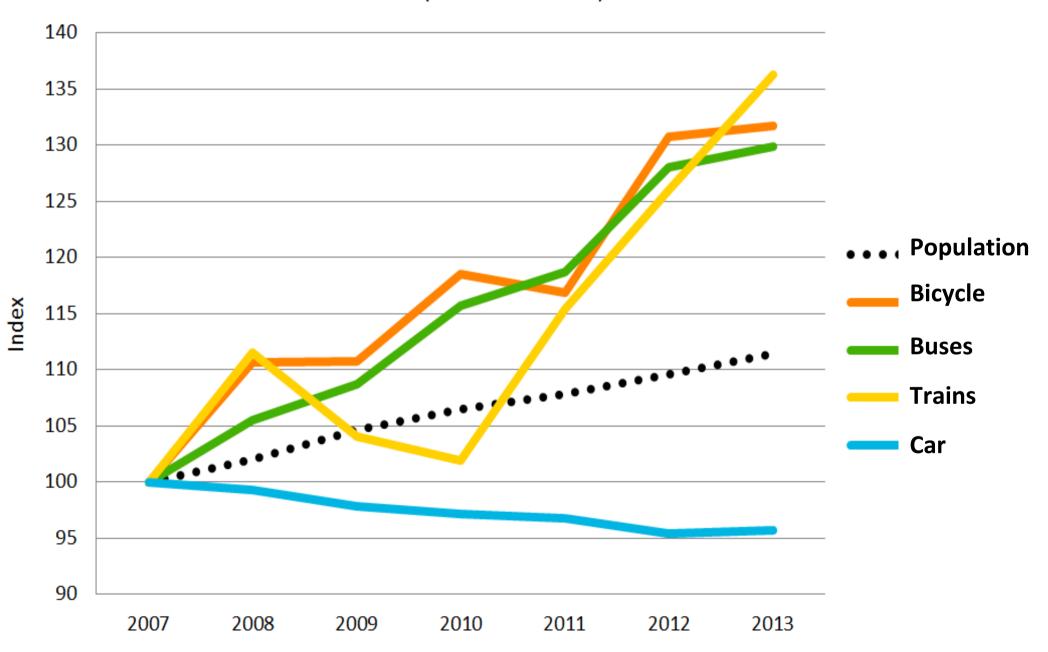
A young, global and growing city in a growing region

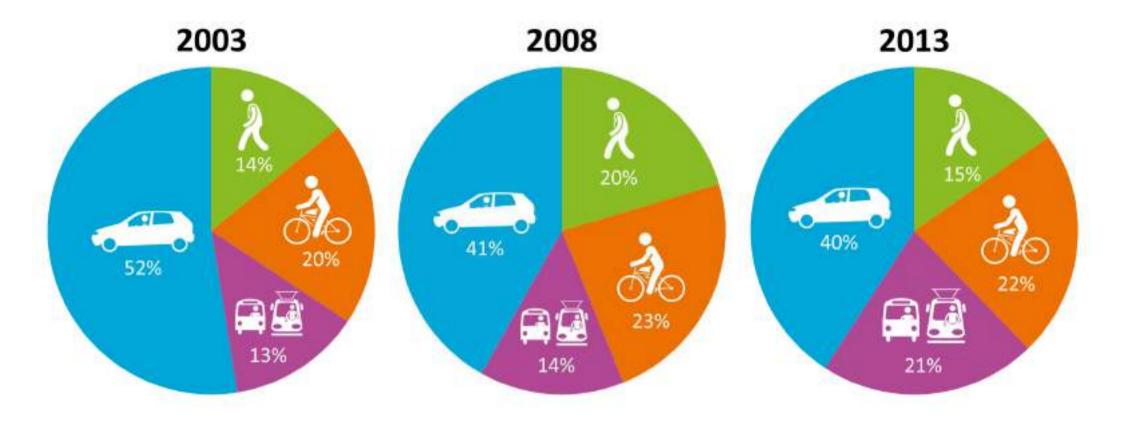
- Sweden's third largest city, growing fast
- 31 % of inhabitants foreign born from 177 countries, 150 languages
- 315,000 inhabitants, half under 35
- In region of 3.8 million inhabitants, 1.3 million on Swedish side
- 250,000 companies with 1.8 million employees
- 14 universities with 140,000 students
- 11 million people commute by train over Öresund Bridge every year




Traffic development since 2007

(2007=index 100)



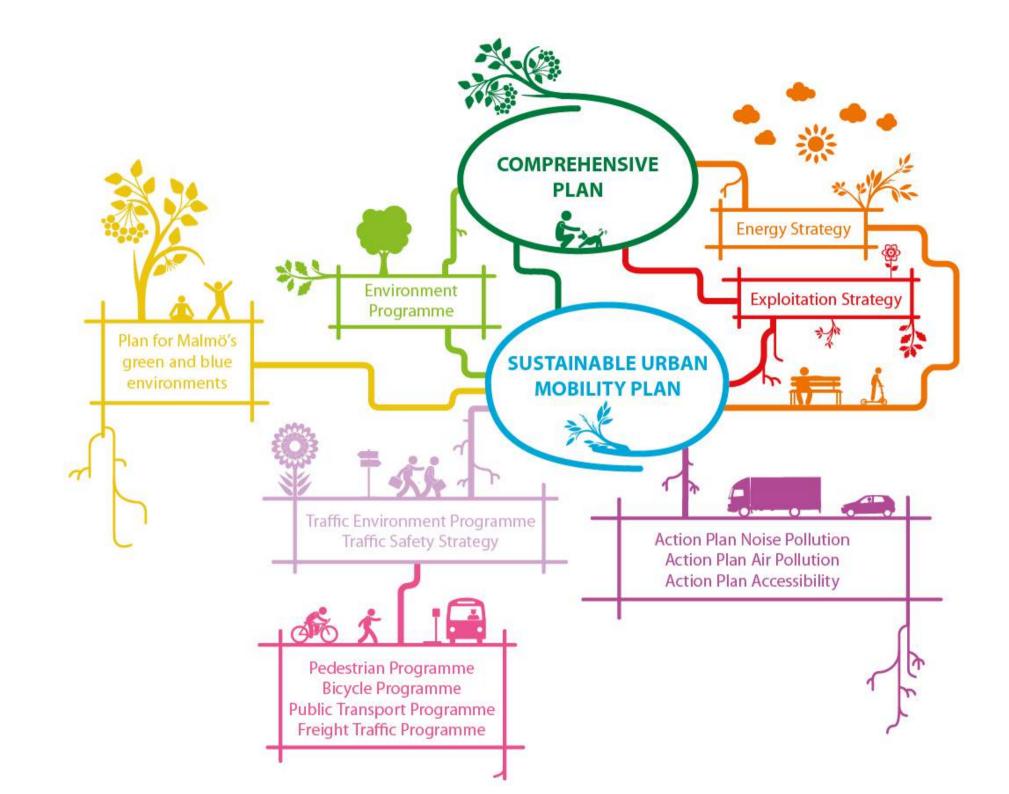


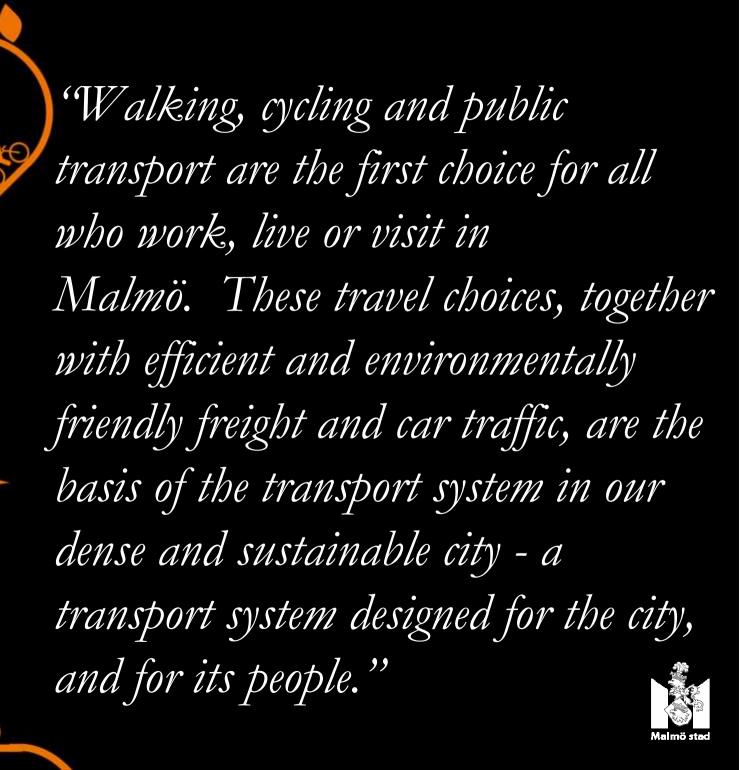


Background

- Urbanisation growing region and city, 315 000 pop.
- 2012 city land use plan dense, mixed, green and short distance city – urban development
- External effects
- All aspects of sustainability
- Holistic approach on transport and urban planning





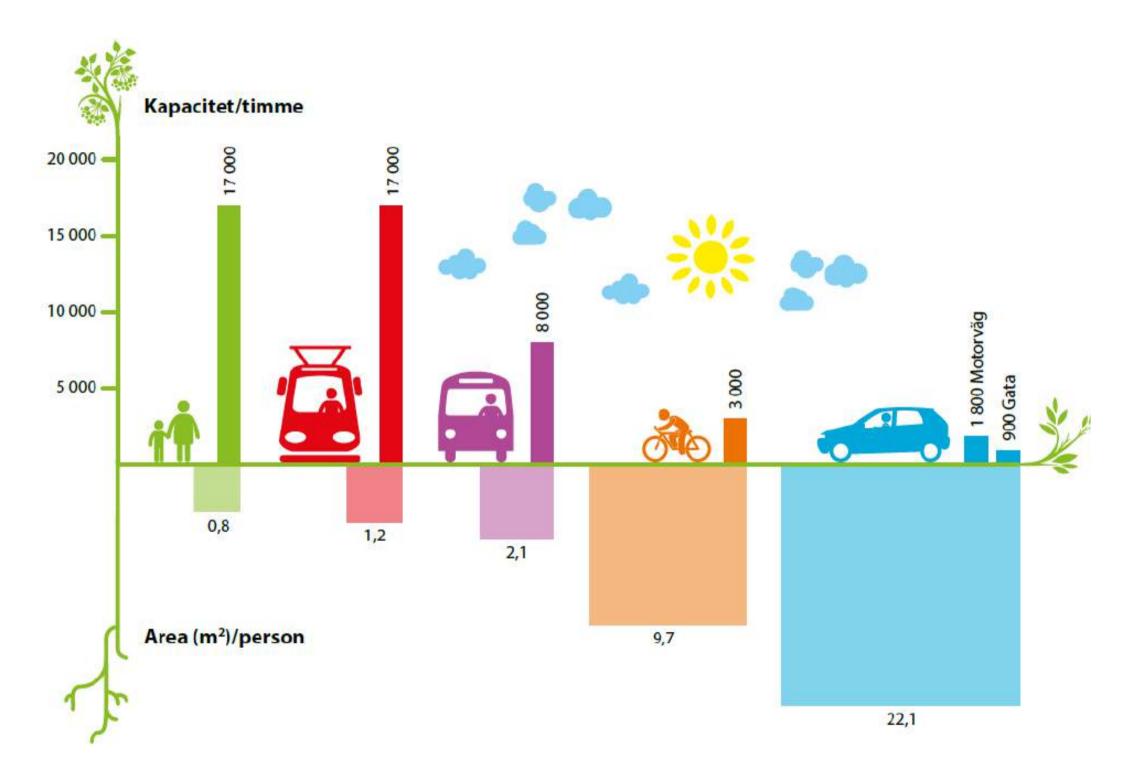


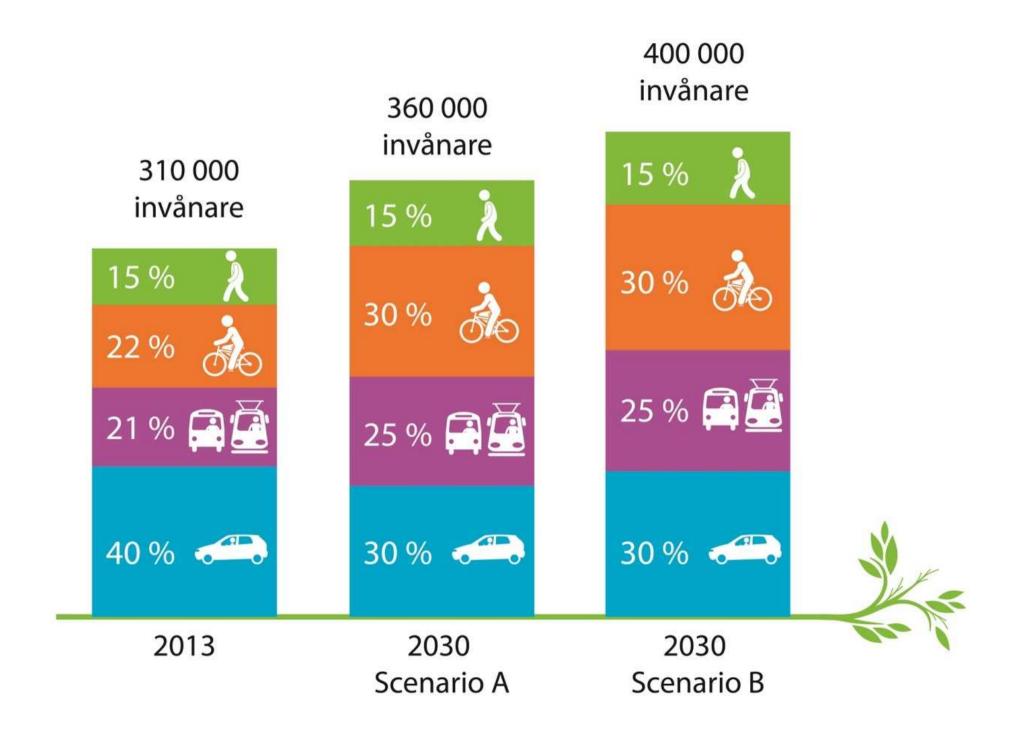


- 1 Transport needs
- 2 Grid overview
- 3 What is a city street?
- 4 Priority
- 5 Congestion
- 6 Parking
- 7 Commuting
- (8) Priority + grid overview







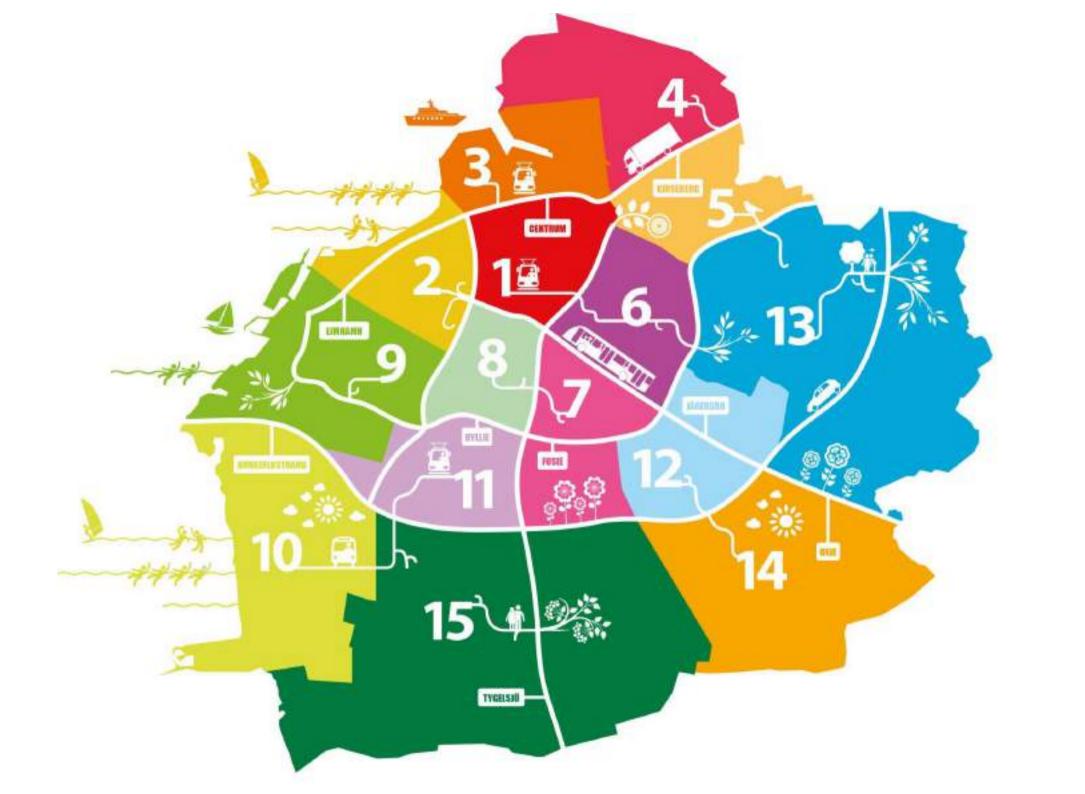




- 1 Transport needs
- 2 Grid overview
- 3 What is a city street?
- 4 Priority
- 5 Congestion
- 6 Parking
- 7 Commuting
- (8) Priority + grid overview









- 1 Transport needs
- 2 Grid overview
- 3 What is a city street?
- 4 Priority
- 5 Congestion
- 6 Parking
- 7 Commuting
- (8) Priority + grid overview



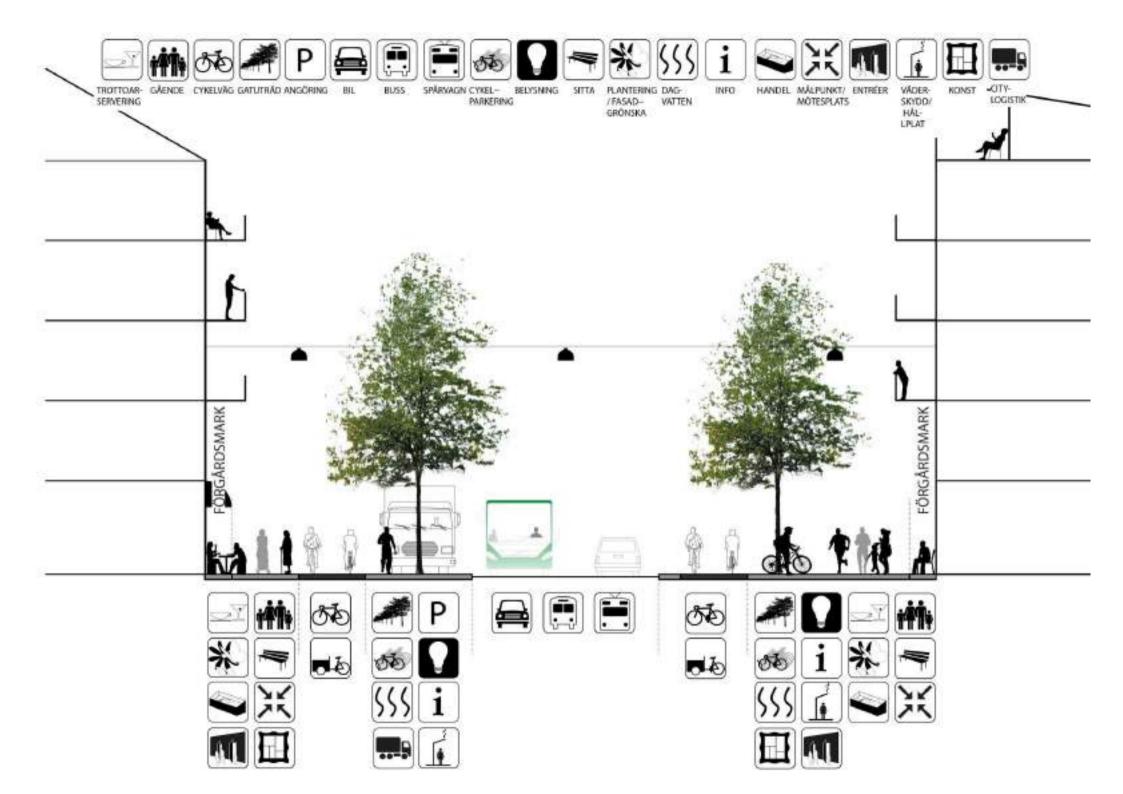


What should define a citystreet?

- Room for all people
- Calm pace
- Short distance between the crossing points
- A well defined street space and zone closest to the facade
- Trees and plantations
- Explicit usage
















- 1 Transport needs
- 2 Grid overview
- 3 What is a city street?
- 4 Priority
- 5 Congestion
- 6 Parking
- 7 Commuting
- (8) Priority + grid overview





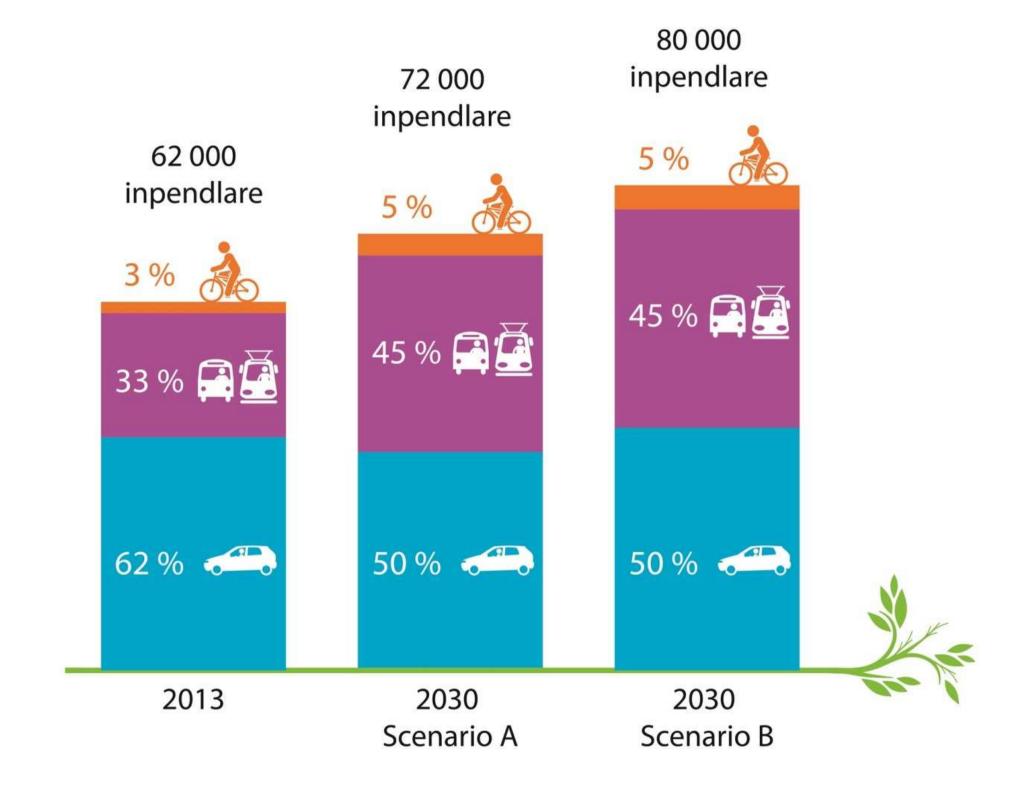




- 1 Transport needs
- 2 Grid overview
- 3 What is a city street?
- 4 Priority
- 5 Congestion
- 6 Parking
- 7 Commuting
- (8) Priority + grid overview













MalmöExpressen

- BRT-system introduced in 2014
- Connecting eastern part with the western part of the city
- 16,6 km route 10,5 km dedicated bus lanes
- 14 busses in service
- Every 5 minute in peak hour
- 7 million € investment.
- Further investments planned in rail and tram











dialogue

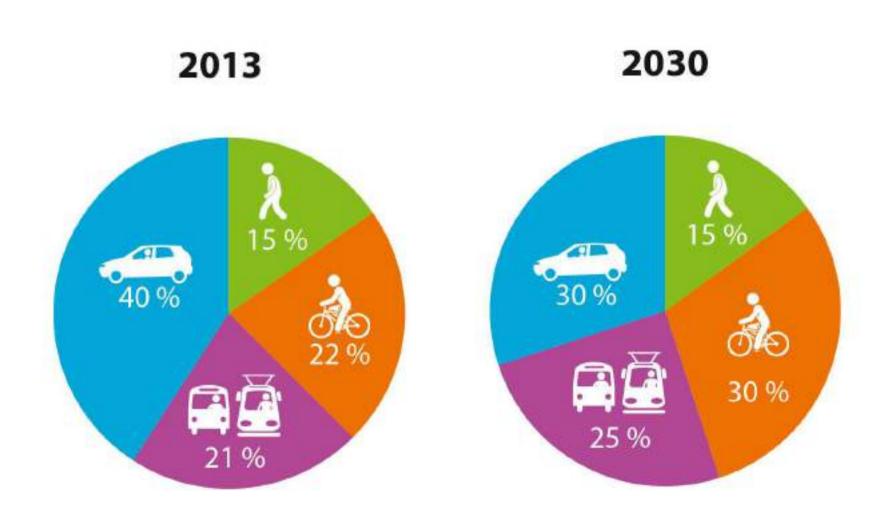
18 % - "Better accessibility and more space for the cars within the city"

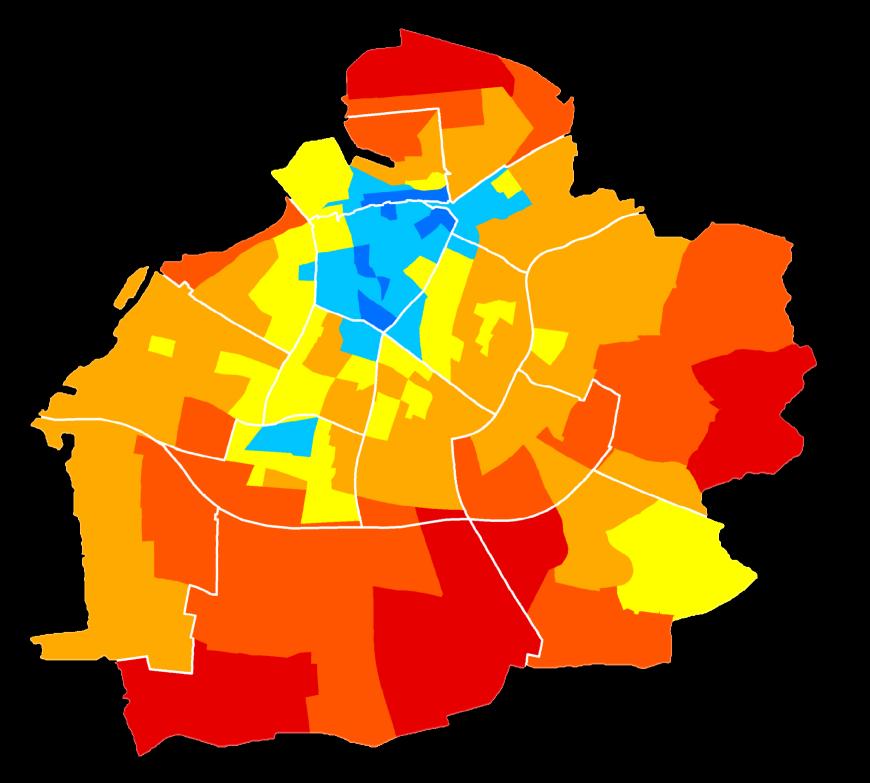
34 % - "Calmer traffic within the city"

47 % - "A city-center where more streetspace is dedicated for walking, biking and public transport"



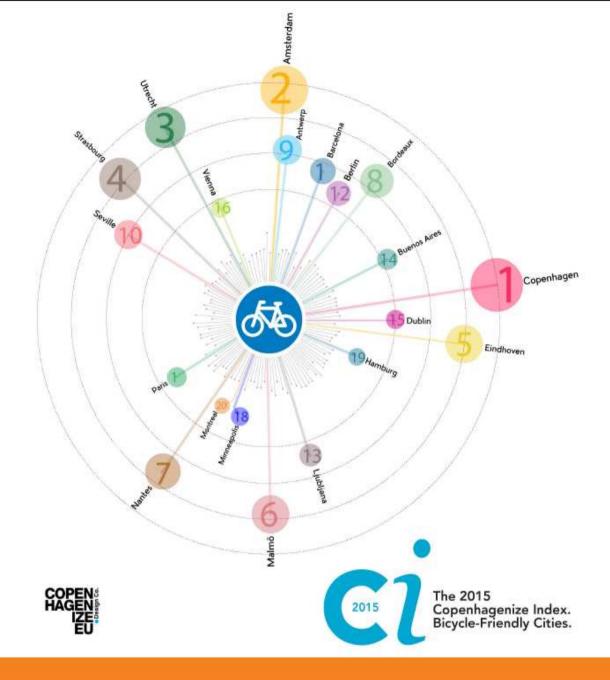
opportunities













40 million euros in 7 years for investing in a mix of both soft and hard measures

- Strengthen the profile as a cycle city
- Maintenance/operational measures
- Comprehensive infrastructure measures
- Minor infrastructure measures
- Measures for improved parking







360 all the car trips are ridiculously short







we celebrated cyclists in the morning rush hour.





